Global Halyomorpha halys establishment: research progress

Co-leaders: Senait D. Senay¹ and Richard Baker²

 1 International Science & Technology Practice & Policy (InSTePP), University of Minnesota

²Department for Environment, Food and Rural Affairs (Defra)

11th International Pest Risk Research Group Meeting, Ottawa, Canada 29th August – 1st September 2017













Team members

Members list

Hernando Acosta Richard Baker Catherine Jarnevich Tim Haye John Kean Sunil Kumar Darren Kriticos Amy Morey
Craig Philips
Mariona Roigé
Senait Senay
Helen Sofaer
Ursula Torres
Rob Venette
Sue Worner

Additional members*

To be added here...

* A more complete list will be communicated after including newly added members after this meeting.

Original project plan/layout

Data/Knowledge – What we know now? What exists now? What has been found out?

- Locational data presences/absences, verification, evaluation, issues around sourcing data.
- More data from native range in China and to Zhu et al.
- Climate data, Climond and other available databases, scale of data
- Biotic data pest life cycle, predators, parasites, overwintering strategy (indoor/outdoors), plus other information.
- Host maps and issues

Data exploration

SOM analyses of species data

PCA analysis of climate data

Niche stability/expansion analysis

Maxent data exploration

Models

Phenology model

Climate match and Climex

Maxent

Other correlative models

Multi-modelling approach with Correlative mode s

MARS

SVIVI

Random forests

ANN

Consensus or hybrid model

Completed tasks

Not attempted/ongoing tasks

Preliminary result

Collecting and cleaning presence data

SI-4: Sources of Halyomorpha halys presence records

Geo-referenced point locations where *H. halys* has been reported and confirmed as established were compiled within two different datasets. Unique records were obtained from the following sources:

Source ID	Source	Qty	Duplicate	Remark
1 -initial	The USGS Biodiversity Information	23		http://bison.usgs.ornl.gov
	Serving Our Nation (BISON) online			
	database			
2- initial	EDDMapS database	2,742		
3- initial	European Plant Protection Organization	1		reported place names geo-referenced through
	(EPPO) report 2013/5			google earth
4-initial	EPPO report 2014/3	2		reported place names geo-referenced through
				Google earth™
5- initial	Global Biodiversity Information Facility	31		http://www.gbif.org, Presences in USA and Japan
	(GBIF) portal	-		map, // mm. gomo. g/ mesemes m oor ama sepan
C reserved	Clabel Investor Consider Information	_	4	

Initial dataset (hh.set1)

Total = 3,189

After duplicates were removed = 492

Unique to this dataset = 22

Removed locations include: Alaska, Florida and Arizona.

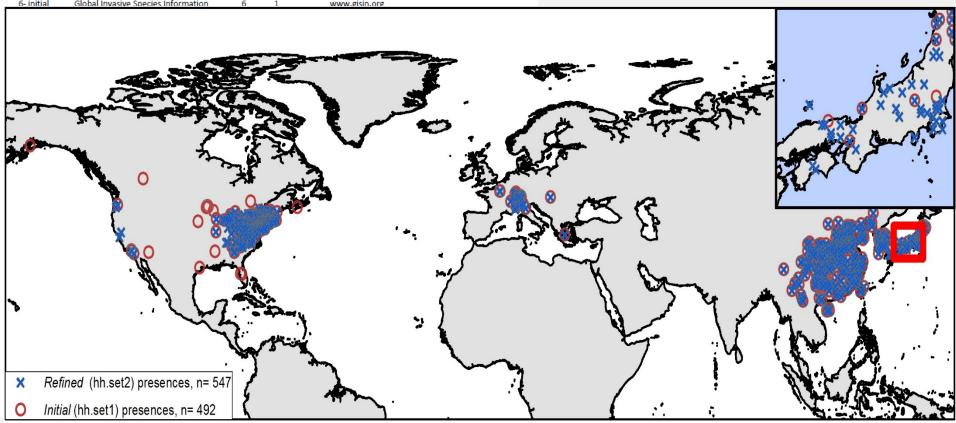
Refined dataset (hh.set2)

Total = 3,384

After duplicates were removed = 547

Unique to this dataset = 77

Added locations include: More locations in Japan



Two *H. halys* potential distribution studies done independently

Senay et al under review

- Has been submitted to the Scientific Reports
 Journal
- Models:
 - Correlative multi-modelling framework (QDA, LOG, RF, SVM, NNET)
 - Multi-model analysis for projecting the global distribution of
 - Halyomorpha halys
 - 3 Senait D. Senay^{1*}, Craig B. Phillips^{2,4}, Ursula Torres³, John Kean^{2,4}, Robert C.
 - 4 Venette⁵ and Susan P. Worner³
 - International Science & Technology Practice & Policy (InSTePP), Dept. of Applied
 Economics, University of Minnesota, 1994 Buford Ave., 248E Ruttan Hall, St. Paul, MN
 - 7 55108, USA
 - 9 ²AgResearch Limited, Private Bag 4749, Christchurch 8140, New Zealand
 - ³BioProtection Research Centre, PO Box 85084, Lincoln University, Lincoln 7674, New
 - 12 Zealand

13

15

- 14 ⁴Better Border Biosecurity, <u>www.b3nz.org</u>
- 16 Northern Research Station, Forest Service, United States Department of Agriculture, 1992
- 7 Folwell Ave., St. Paul, MN 55108
- 18

Senay, S. D., C. B. Phillips, U. Torres, J. Kean, R. C. Venette, and S. P. Worner. submitted. Multi-model analysis for projecting the global distribution of *Halyomorpha halys*.

Kriticos et al 2017

- Has been published in the Journal of Pest Science
- Model:
 - CLIMEX



particularly in central and southern states of the USA. In

Europe, there is substantial potential for further spread, though under historical climate the UK, Ireland, Scandi-

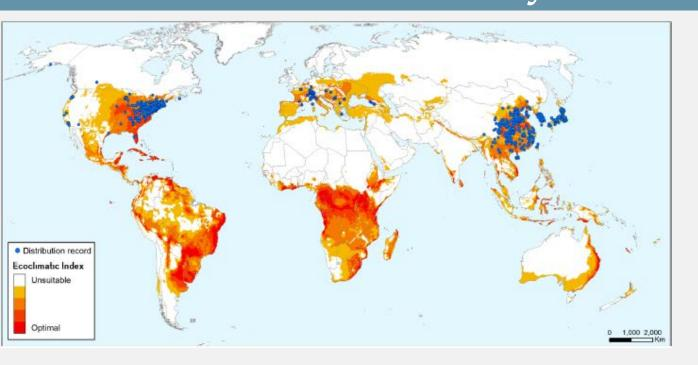
Kriticos, D. J., J. M. Kean, C. B. Phillips, S. D. Senay, H. Acosta, and T. Haye. 2017. The potential global distribution of the brown marmorated stink bug, Halyomorpha halys, a critical threat to plant biosecurity. Journal of Pest Science:1-11.

bution of H. halys using CLIMEX, a process-oriented

bioclimatic niche model. The model was validated with

Both studies made use of the presence data collected by the establishment group.

CLIMEX model result by Kriticos et al 2017



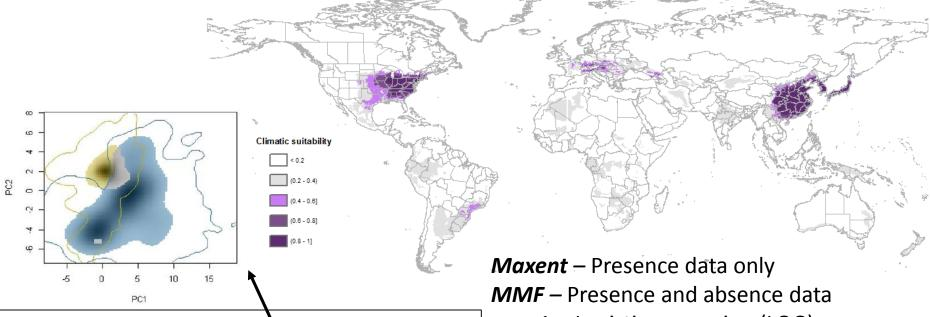
Parameter	Mnemonic	Unit	
Temperature requirements			
Limiting low temperature	DV0	12	°C
Lower optimal temperature	DV1	27	°C
Upper optimal temperature	DV2	30	°C
Limiting high temperature	DV3	33	°C
Degree-days per generation	PDD	595	°C days
Soil moisture			
Limiting low soil moisture	SM0	0.1	
Lower optimal soil moisture	SM1	0.5	
Upper optimal soil moisture	SM2	1	
Limiting high soil moisture	SM3	1.5	
Diapause			
Diapause induction day length	DPD0	12	h light
Diapause induction temperature	DPT0	5	°C
Diapause termination temperature	DPT1	5	°C
Diapause development days	DPD	0	days
Diapause summer (1) or winter (0)	DPSW	0	
Cold stress			
Temperature threshold	TTCS	-18	°C
Stress accumulation rate	THCS	-0.01	Week-
Heat stress			
Temperature threshold	TTHS	33	°C
Stress accumulation rate	THHS	0.01	Week-
Dry stress			
Threshold soil moisture	SMDS	0.1	
Stress accumulation rate	HDS	-0.01	Week-
Wet stress			
Threshold soil moisture	SMWS	1.5	
Stress accumulation rate	HWS	0.002	Week-
Hot-wet stress			
Threshold soil moisture	TTHW	28	
Threshold temperature	MTHW	1.5	°C
Stress accumulation rate	PHW	0.007	Week-

Take home biosecurity message:

"The CLIMEX model of H. halys indicates the potential for substantial range expansion and infill in Europe and North America"

"The ineffectiveness of local-scale management techniques means that invasion pathway management is likely to be the only effective means of managing the invasion risks into the Southern Hemisphere."

Correlative multi-modelling framework (MMF) study result (Senay et al)



First two principal components for environmental variables correlated with the presence of *H. halys* in its native and invaded ranges:

Grey cells - environments occupied in both the native and invaded ranges (stability).

Blue cells - environments occupied in the native range that are not occupied in the invaded range.

Gold cells - occupied invaded environments that are unoccupied, in the native range (expansion).

- 1. Logistic regression (LOG)
- 2. CART (Classification and Regression Trees)
- 3. RF (Random Forest)
- 4. NB (Naive Bayes)
- 5. SVM (Support Vector Machines)
- 6. NNET (Artificial Neural Networks)
- 7. QDA (Quadratic Discriminant Analysis)
- Top 3 models selected based on Kappa score and are combined to give weighted average, best and worst scenarios

Discussion regarding comparison of the two studies

Senay et al under review

 A paper focused on standardizing multimodelling frameworks using *H. halys* potential global distribution as the case study.

Kriticos et al 2017

 Focused on identifying the global potential climatic suitability for H. halys.

Outcomes so far....

- Both studies conformed when it comes to predicting the invaded and native ranges of *H. halys* globally.
- Both studies showed that H. halys is expanding its range.
- There are a number of locations where the potential climate suitability projection from these studies do not agree. Discussion is ongoing to identify possible reasons and propose solutions as to how adequately quantify/qualify uncertainty surrounding SDM projections.
- Efforts will be made to share the discussion by releasing formalized comment/response documents as supplemental information along with main outputs if time permits.

Change in *H. halys* pest status...

■ *H. halys* has been reported from Georgia (Europe) and Chile (South America) since this project has started both studies have predicted areas within these countries as suitable, further evaluation is needed to confirm if the actual locations of establishment were predicted.

Future plan

- *Evaluate results from the two studies and the climate matching result from Craig et al.
- Explore other model types (Involves all of the establishment team members)
 - Phenology model (Yula, Richard, John Kean?)
 - Other correlative models (possibly those not covered by Senay et al)
 - Mechanistic models
- Finalized consensus or hybrid model (All potentially contribute here)

^{*}The above named individuals are only assigned to organize the listed activities, all members are expected to take part in the exercise/research

Goals to accomplish by end of 2018

- Produce a working paper that details the different steps taken when using the different models to predict the potential distribution of *H. halys*.
 - Provide technical detail and data so that it is replicable by people who seek training to use these models
 - Deposit all data in an open data portal.
- Document the different methods used and the rationale behind the choices
- Discuss any discrepancy between model results and attempt to characterize reason for variation and recommend different modelling techniques for different data when applicable.
- Produce training material

Beyond 2018....

 Produce a journal article that reports the results of the different H. halys establishment risk models, their differences, similarities and recommendations for the optimal use of species distribution models, specific modelling techniques and appropriate model validation.

Other BMSB related projects

A cloud based high-performance computing (HPC) compatible individual-based dispersal (IBM) model is proposed

- If funded the project will look into:
 - Both the self and human mediated dispersal rate, extent and potential of *H. halys* in Minnesota, USA.
 - A set of biological parameters that are needed to parametrize an IBM model are being compiled
 - An open source dispersal model is being assessed for parallelization so that it is compatible to a cloud based HPC environment
 - The dispersal modelling platform will include economic models to assess economic risk from *H. halys* dispersal.
 - The model will be capable of running different dispersal, landscape and management scenarios

Thank you & please join us!

Establishment Group Contact:

Senait Senay ssenay@umn.edu

[Richard Baker

Richard.Baker@defra.gsi.gov.uk]

